

Action 8 - Data Standards Supporting Citizen Participation in Urban Planning

Participatory Data Specification

Theme: Urban planning & citizen participation

Objective: Better Regulation **Date enacted**: 04.04.2019

Regulatory agency: LGV (Hamburg) and SBF (Helsingborg)

Content

PDS Overview diagram	3
ParticipatoryProject diagram	4
Actors diagram	5
ParticipatoryData diagram	6
Data Types diagram	7
Classes, Enumerations and Data Types	8
Attachment	8
Author	9
Comment	10
Contribution	12
ContributionProcessed	16
MainProject	16
Organization	19
ParticipatoryProject	20
PersonalData	23
StandardCategoriesList	24
StandardSubcategoriesList	24
AgeCategories	24
Category Value	25
ContributionTypes	25
CountryCodes	25
CustomAttributeType	25
EPSGCode	25
Genders	25
Geometry	26
IdType	26
KeywordValue	26
LanguageTag	26
LAU	27
LocalDateTime	27
MimeTypes	27
ProcessingSteps	
ProjectTypes	
SentimentType	28
StatusValue	28
URL	28

PDS Overview diagram

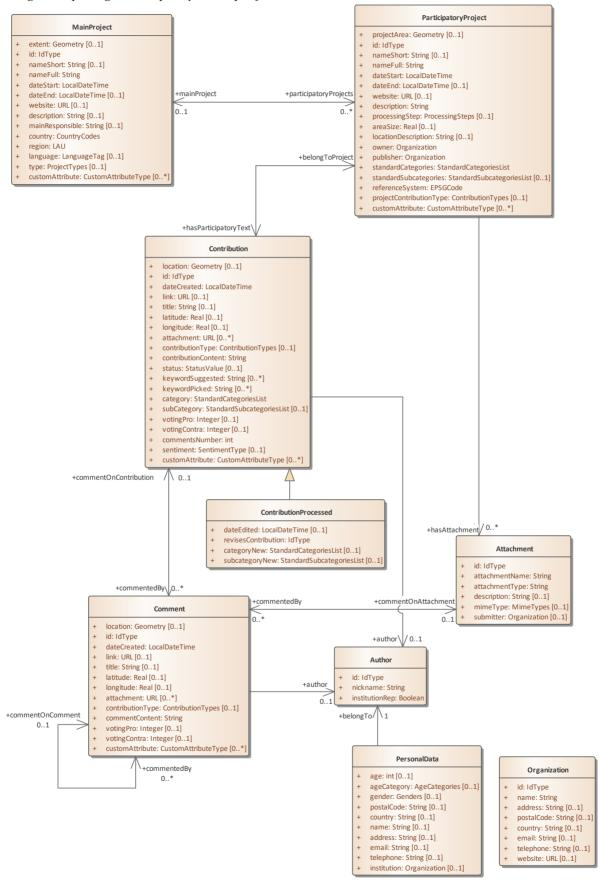


Figure 1: PDS Overview

ParticipatoryProject diagram

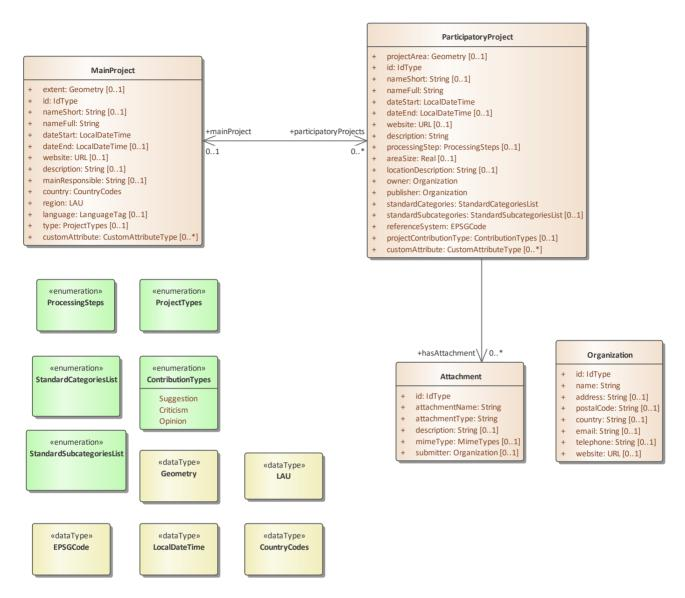


Figure 2: ParticipatoryProject

Actors diagram

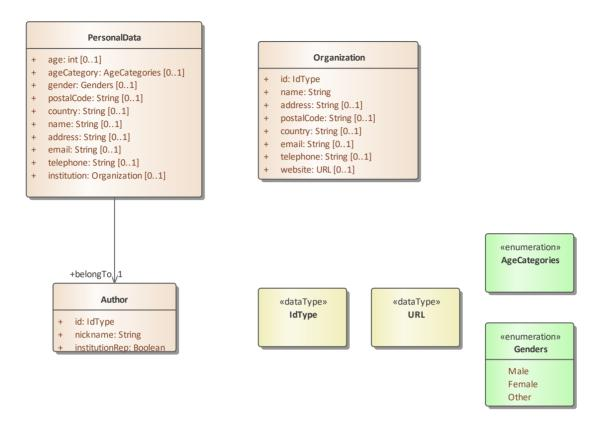


Figure 3: Actors

ParticipatoryData diagram

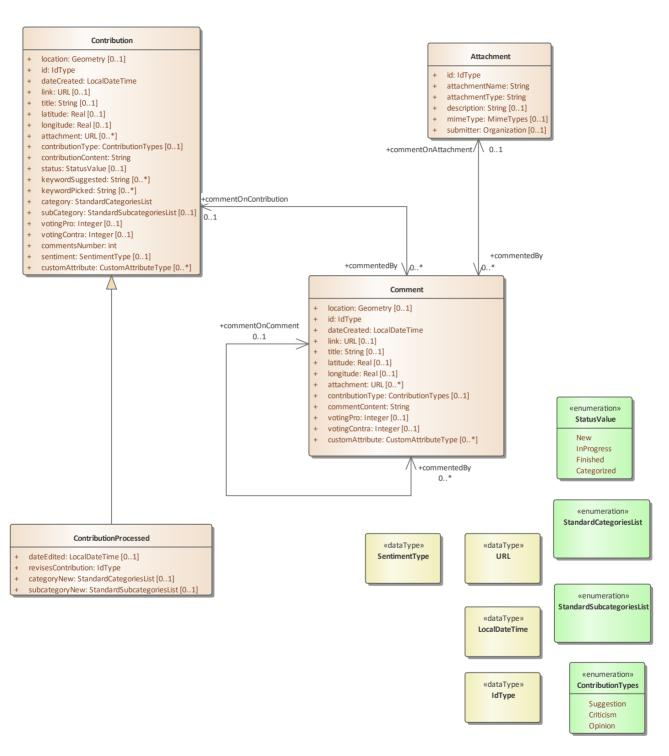


Figure 4: ParticipatoryData

Data Types diagram

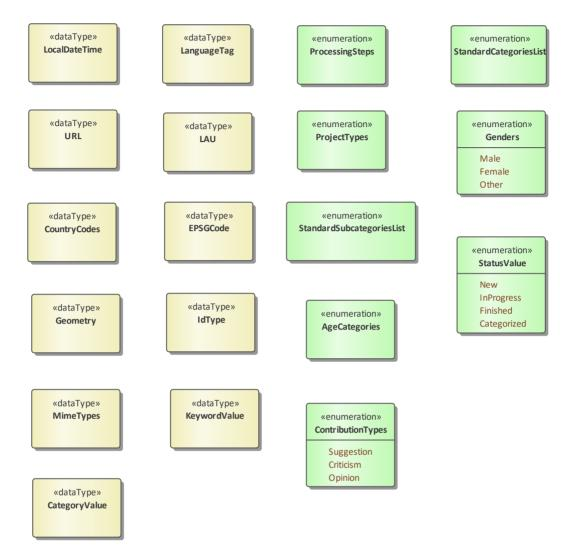


Figure 5: Data Types

Classes, Enumerations and Data Types

Attachment

Class in package 'Participatory Data Specification'

This class represents all kinds of attached materials in the participatory project.

For example design variants are often presented in a participatory project, on which citizens express their opinion. Each design would be a *Attachment* object.

TTRIBUTES	
id : IdType Public	[Is static True. Containment is Not Specified.]
attachmentName : String Public	
Name of the attachment	[Is static True. Containment is Not Specified.]
attachmentType : String Public	
The type of the attachment. E.g. design, document, report etc.	[Is static True. Containment is Not Specified.]
 description: String Public Multiplicity: ([01], Allow duplicates: 0, Is ordered: False) 	
A detailed description of the attached document	[Is static True. Containment is Not Specified.]
mimeType : MimeTypes Public Multiplicity: ([01], Allow duplicates: 0, Is ordered: False)	
Media type of the attachment	[Is static True. Containment is Not Specified.]
Submitting organization of the attachment e.g. a design firm	[Is static True. Containment is Not Specified.]

Association (direction: Bi-Directional) Source: Public commentedBy (Class) Comment Cardinality: [0..*] Target: Public commentOnAttachment (Class) Attachment Cardinality: [0..1]

ASSOCIATIONS

Association (direction: Source -> Destination)

Source: Public (Class) ParticipatoryProject

Target: Public hasAttachment (Class) Attachment

Cardinality: [0..*]

Attached files to a project

Author

Class in package 'Participatory Data Specification'

Author of a contribution or a comment

ATTRIBUTES



id: IdType Public

An automatically generated ID of the author

[Is static True. Containment is Not Specified.]

ickname: String Public

The name, under which the citizen prefers to be referred to on the platform.

[Is static True. Containment is Not Specified.]

institutionRep: Boolean Public

Specifies if a person is a representative from a certain institution

[Is static True. Containment is Not Specified.]

ASSOCIATIONS



Association (direction: Destination -> Source)

Source: Public belongTo (Class) Author

Cardinality: [1]

Target: Public (Class) PersonalData

Owner of the personal data



Association (direction: Source -> Destination)

Source: Public (Class) Comment

Target: Public author (Class) Author

Cardinality: [0..1]

Author who wrote the contribution or comment

19 March, 2021 Data Modeling Report

ASSOCIATIONS

Association (direction: Source -> Destination)

Source: Public (Class) Contribution

Target: Public author (Class) Author

Cardinality: [0..1]

Author who wrote the contribution or comment

Comment

Class in package 'Participatory Data Specification'

Comments made by the public. A comment can be made either to a citizen contribution or to another comment.

ATTRIBUTES

location : Geometry Public

Multiplicity: ([0..1], Allow duplicates: 0, Is ordered: False)

Location the contribution concerns, could be a point, a line or a polygon. This field should always be filled if the contribution can be located.

[Is static True. Containment is Not Specified.]

id: IdType Public

Automatically generated identifier

[Is static True. Containment is Not Specified.]

dateCreated : LocalDateTime Public

Automatically generated date when contribution was created

[Is static True. Containment is Not Specified.]

♦ link : URL Public

Multiplicity: ([0..1], Allow duplicates: 0, Is ordered: False)

URL to a specific contribution, if existing

[Is static True. Containment is Not Specified.]

vitle: String Public

Multiplicity: ([0..1], Allow duplicates: 0, Is ordered: False)

Title of contribution

[Is static True. Containment is Not Specified.]

latitude : Real Public

Multiplicity: ([0..1], Allow duplicates: 0, Is ordered: False)

Latitude of the point where the stated issue in the contribution is located (WGS 84). When the location is specified with a line or polygon, this field should be left blank.

ATTRIBUTES

[Is static True. Containment is Not Specified.]

longitude : Real Public

Multiplicity: ([0..1], Allow duplicates: 0, Is ordered: False)

Longitude of the point where the stated issue in the contribution is located (WGS 84). When the location is specified with a line or polygon, this field should be left blank.

[Is static True. Containment is Not Specified.]

attachment : URL Public

Multiplicity: ([0..*], Allow duplicates: 0, Is ordered: False)

URL to the attachments. For example photos and documents can be included as attachments.

[Is static True. Containment is Not Specified.]

contributionType: ContributionTypes Public Multiplicity: ([0..1], Allow duplicates: 0, Is ordered: False)

List of the predefined types of contribution, e.g. suggestion, opinion, criticism

[Is static True. Containment is Not Specified.]

commentContent : String Public

Content of the comment

[Is static True. Containment is Not Specified.]

votingPro : Integer Public Multiplicity: ([0..1], Allow duplicates: 0, Is ordered: False)

Citizens have the possibility to vote for or against a contribution. This feature is optional, the final results of the pro-voting will be stored here.

[Is static True. Containment is Not Specified.]

votingContra: Integer Public
 Multiplicity: ([0..1], Allow duplicates: 0, Is ordered: False)

Citizens have the possibility to vote for or against a contribution. This feature is optional, the final results of the contra-voting will be stored here.

[Is static True. Containment is Not Specified.]

customAttribute: CustomAttributeType Public Multiplicity: ([0..*], Allow duplicates: 0, Is ordered: False)

The participatory data may need more attributes than specified in this model. For this purpose the data model can be extended according to need.

[Is static True. Containment is Not Specified.]

ASSOCIATIONS

SSOCIATIONS	
Association (direction: Bi-Directional)	
Source: Public commentOnComment (Class) Comment Cardinality: [01]	Target: Public commentedBy (Class) Comment Cardinality: [0*]
Comment which is commented	Other comments made to this comment object
Association (direction: Source -> Destination)	
Source: Public (Class) Comment	Target: Public author (Class) Author Cardinality: [01]
	Author who wrote the contribution or comment
Association (direction: Bi-Directional)	
Source: Public commentedBy (Class) Comment Cardinality: [0*]	Target: Public commentOnContribution (Class) Contribution Cardinality: [01]
Points to the comments made to the contribution	Contribution which the comment comments on or related to.
Association (direction: Bi-Directional)	
Source: Public commentedBy (Class) Comment Cardinality: [0*]	Target: Public commentOnAttachment (Class) Attachment Cardinality: [01]
Association (direction: Bi-Directional)	
Source: Public commentOnComment (Class) Comment Cardinality: [01]	Target: Public commentedBy (Class) Comment Cardinality: [0*]
Comment which is commented	Other comments made to this comment object

Contribution

Class in package 'Participatory Data Specification'

Contribution written by the citizens.

INCOMING STRUCTURAL RELATIONSHIPS

→ Generalization from ContributionProcessed to Contribution

[Direction is 'Bi-Directional'.]

ATTRIBUTES

ATTRIBUTES

location : Geometry Public

Multiplicity: ([0..1], Allow duplicates: 0, Is ordered: False)

Location the contribution concerns, could be a point, a line or a polygon. This field should always be filled if the contribution can be located.

[Is static True. Containment is Not Specified.]

id: IdType Public

Automatically generated identifier

[Is static True. Containment is Not Specified.]

dateCreated : LocalDateTime Public

Automatically generated date when contribution was created

[Is static True. Containment is Not Specified.]

link: URL Public Multiplicity: ([0..1], Allow duplicates: 0, Is ordered: False)

URL to a specific contribution, if existing

[Is static True. Containment is Not Specified.]

title: String Public
Multiplicity: ([0..1], Allow duplicates: 0, Is ordered: False)

Title of contribution

[Is static True. Containment is Not Specified.]

latitude: Real Public Multiplicity: ([0..1], Allow duplicates: 0, Is ordered: False)

Latitude of the point where the stated issue in the contribution is located (WGS 84). When the location is specified with a line or polygon, this field should be left blank.

[Is static True. Containment is Not Specified.]

longitude: Real Public Multiplicity: ([0..1], Allow duplicates: 0, Is ordered: False)

Longitude of the point where the stated issue in the contribution is located (WGS 84). When the location is specified with a line or polygon, this field should be left blank.

[Is static True. Containment is Not Specified.]

attachment: URL Public
Multiplicity: ([0..*], Allow duplicates: 0, Is ordered: False)

URL to the attachments. For example photos and documents can be included as attachments.

[Is static True. Containment is Not Specified.]

ATTRIBUTES

contributionType : ContributionTypes Public

Multiplicity: ([0..1], Allow duplicates: 0, Is ordered: False)

List of the predefined types of contribution, e.g. suggestion, opinion, criticism

[Is static True. Containment is Not Specified.]

contributionContent : String Public

Content of the contribution

[Is static True. Containment is Not Specified.]

status: Status Value Public Multiplicity: ([0..1], Allow duplicates: 0, Is ordered: False)

The current status of the contribution, if it was not yet worked on, categorized, in progress or already finished etc.

[Is static True. Containment is Not Specified.]

keywordSuggested: String Public Multiplicity: ([0..*], Allow duplicates: 0, Is ordered: False)

A typical function of AI text analyze is the identification of keywords. Upon input, a AI-based system can suggest keywords for the author to choose from, the chosen keywords will then be assigned to the contribution and used for clustering

[Is static True. Containment is Not Specified.]

keywordPicked: String Public Multiplicity: ([0..*], Allow duplicates: 0, Is ordered: False)

From the keywords that the AI system suggested, some are accepted and some rejected by the user. User might also suggest other values. The accepted and user generated keywords are stored here for further processing.

[Is static True. Containment is Not Specified.]

category : StandardCategoriesList Public

Chosen by the contributor, this is a value from the list of standard categories defined by the project owner.

[Is static True. Containment is Not Specified.]

subCategory: StandardSubcategoriesList Public Multiplicity: ([0..1], Allow duplicates: 0, Is ordered: False)

Chosen by the contributor from a list of standard subcategories defined by the product owner.

[Is static True. Containment is Not Specified.]

votingPro : Integer Public
Multiplicity: ([0..1], Allow duplicates: 0, Is ordered: False)

Citizens have the possibility to vote for or against a contribution. This feature is optional, the final results of the pro-voting will be stored here.

[Is static True. Containment is Not Specified.]

ATTRIBUTES

TIRIBUTES

votingContra : Integer Public

Multiplicity: ([0..1], Allow duplicates: 0, Is ordered: False)

Citizens have the possibility to vote for or against a contribution. This feature is optional, the final results of the contra-voting will be stored here.

[Is static True. Containment is Not Specified.]

ommentsNumber: int Public

The total number of comments on a contribution

[Is static True. Containment is Not Specified.]

sentiment: SentimentType Public Multiplicity: ([0..1], Allow duplicates: 0, Is ordered: False)

Here an example of a custom attribute: sentiment. Another typical function of AI text analysis is the identification of sentiment. The result can be represented in different ways. Whether classified into categories like positive, negative and neutral or represented on a certain scale, this can be further specified by the data analyst and project owner.

[Is static True. Containment is Not Specified.]

customAttribute: CustomAttributeType Public Multiplicity: ([0..*], Allow duplicates: 0, Is ordered: False)

The participatory data may need more attributes than specified in this model. For this purpose the data model can be extended according to need.

[Is static True. Containment is Not Specified.]

ASSOCIATIONS

/ Association (direction: Source -> Destination)

Source: Public (Class) Contribution

Target: Public author (Class) Author

Cardinality: [0..1]

Author who wrote the contribution or comment

Association (direction: Bi-Directional)

Source: Public commentedBy (Class) Comment

Cardinality: [0..*]

Points to the comments made to the contribution

Target: Public commentOnContribution (Class)

Contribution

Cardinality: [0..1]

Contribution which the comment comments on or related to.

Association (direction: Bi-Directional)

Source: Public belongToProject (Class) ParticipatoryProject

The participatory project, to which the comments belong

Target: Public hasParticipatoryText (Class)

Contribution

Contributions made in a participatory project

ContributionProcessed

Class in package 'Participatory Data Specification'

In some cases it may be deemed necessary to modify some of the contributions. In this case this changing process should be documented using this class. The modified contribution shall be stored in addition to the original one.

OUTGOING STRUCTURAL RELATIONSHIPS

Generalization from ContributionProcessed to Contribution

[Direction is 'Bi-Directional'.]

ATTRIBUTES

dateEdited : LocalDateTime Public Multiplicity: ([0..1], Allow duplicates: 0, Is ordered: False)

Automatically generated date when contribution was edited

[Is static True. Containment is Not Specified.]

revisesContribution : IdType Public

The ID of the original contribution which was revised.

[Is static True. Containment is Not Specified.]

categoryNew : StandardCategoriesList Public Multiplicity: ([0..1], Allow duplicates: 0, Is ordered: False)

After processing, the responsible person for analyzing the data could decide to reassign the contribution to a new category, this will be recorded here.

[Is static True. Containment is Not Specified.]

subcategoryNew: StandardSubcategoriesList Public Multiplicity: ([0..1], Allow duplicates: 0, Is ordered: False)

After processing, the responsible person for analyzing the data could decide to reassign the contribution to a new subcategory, this will be recorded here.

[Is static True. Containment is Not Specified.]

MainProject

Class in package 'Participatory Data Specification'

A main project is to be understood as the overall planning process. This could be redevelopment project, a comprehensive plan, a local planning or a regional plan, etc. The main project has a long time span with different, participatory and non-participatory, phases, which could include various participatory projects.

ATTRIBUTES extent : Geometry Public Multiplicity: ([0..1], Allow duplicates: 0, Is ordered: False) Geographical extent of the main project (whole planning project) [Is static True. Containment is Not Specified.] id: IdType Public An automatically generated identifier for the project [Is static True. Containment is Not Specified.] nameShort : String Public Multiplicity: ([0..1], Allow duplicates: 0, Is ordered: False) Short name or abbreviation of the project [Is static True. Containment is Not Specified.] nameFull : String Public The full, formal name of the project [Is static True. Containment is Not Specified.] dateStart : LocalDateTime Public Starting date of the project, compliant to the ISO 8601 (YYYY-MM-DDThh:mm:ssTZD) ISO 8601, the International Standard for the representation of dates and times https://www.w3.org/TR/NOTE-datetime [Is static True. Containment is Not Specified.] dateEnd : LocalDateTime Public Multiplicity: ([0..1], Allow duplicates: 0, Is ordered: False) Ending date of the project, compliant to the ISO 8601 (YYYY-MM-DDThh:mm:ssTZD) [Is static True. Containment is Not Specified.] website : URL Public Multiplicity: ([0..1], Allow duplicates: 0, Is ordered: False) URL to the web site of the project [Is static True. Containment is Not Specified.] description : String Public Multiplicity: ([0..1], Allow duplicates: 0, Is ordered: False) Description of the main project, e.g. project type, aim of the project, expected outcomes etc. [Is static True. Containment is Not Specified.]

ATTRIBUTES

mainResponsible : String Public

Multiplicity: ([0..1], Allow duplicates: 0, Is ordered: False)

Name of the main responsible person, unit or organization for the main project

[Is static True. Containment is Not Specified.]

country: CountryCodes Public

The country of the project represented as a ISO 3166 country code, e.g. GER

[Is static True. Containment is Not Specified.]

region : LAU Public

Region of the project in accordance with the LAU code

[Is static True. Containment is Not Specified.]

language: LanguageTag Public Multiplicity: ([0..1], Allow duplicates: 0, Is ordered: False)

The original language used in the project, represented as an IETF language tag, for explanation see also the definition of LanguageTag

[Is static True. Containment is Not Specified.]

type: ProjectTypes Public
Multiplicity: ([0..1], Allow duplicates: 0, Is ordered: False)

type of the project (e.g. comprehensive plan, urban design, etc.) defined by the project owner

[Is static True. Containment is Not Specified.]

customAttribute: CustomAttributeType Public Multiplicity: ([0..*], Allow duplicates: 0, Is ordered: False)

If necessary more custom attributes could be added to the class

[Is static True. Containment is Not Specified.]

ASSOCIATIONS

Association (direction: Bi-Directional)

Source: Public participatoryProjects (Class) ParticipatoryProject Cardinality: [0..*]

Participatory projects related to a main project

Target: Public mainProject (Class) MainProject Cardinality: [0..1]

Main project, which the participatory project belongs to

Organization

Class in package 'Participatory Data Specification'

Organizations involved in a participatory project. It can be an institution which send representatives to a participatory project or a firm which submits a design concept for the participation.

TTRIBUTES	
id: IdType Public	
An automatically generated identifier of the organization	[Is static True. Containment is Not Specified.]
name: String Public	
Official name of the organization.	[Is static True. Containment is Not Specified.]
address: String Public Multiplicity: ([01], Allow duplicates: 0, Is ordered: False)	
Postal address of the organization.	[Is static True. Containment is Not Specified.]
postalCode: String Public Multiplicity: ([01], Allow duplicates: 0, Is ordered: False)	
Postal Code of the organization	[Is static True. Containment is Not Specified.]
country: String Public Multiplicity: ([01], Allow duplicates: 0, Is ordered: False)	
The country of the organization.	[Is static True. Containment is Not Specified.]
email: String Public Multiplicity: ([01], Allow duplicates: 0, Is ordered: False)	
Email address of the organization.	[Is static True. Containment is Not Specified.]
telephone: String Public Multiplicity: ([01], Allow duplicates: 0, Is ordered: False)	
Telephone number of the organization.	[Is static True. Containment is Not Specified.]
website: URL Public Multiplicity: ([01], Allow duplicates: 0, Is ordered: False)	

ATTRIBUTES

In case the author represents an agency or a company, the web site of this institution can be specified here

[Is static True. Containment is Not Specified.]

ParticipatoryProject

Class in package 'Participatory Data Specification'

A participatory project describes a certain participatory procedure itself, in which the different stakeholders are involved to write their contributions. For each main project there could be as many participatory projects as needed throughout its duration and within its geographical range. A participatory project usually covers the same area as the main project but doesn't have to. For each participatory project the collected data (contributions) would be stored in a database and can later be retrieved through an identifier.

ATTRIBUTES

projectArea : Geometry Public

Multiplicity: ([0..1], Allow duplicates: 0, Is ordered: False)

Area of the participatory project, this field is to be filled if the extent of the participatory project varies from that of the main project of if no main project is specified.

[Is static True. Containment is Not Specified.]



id: IdType Public

An automatically generated identifier for the project

[Is static True. Containment is Not Specified.]

nameShort : String Public

Multiplicity: ([0..1], Allow duplicates: 0, Is ordered: False)

Short name or abbreviation of the project

[Is static True. Containment is Not Specified.]



nameFull: String Public

The full, formal name of the project

[Is static True. Containment is Not Specified.]



dateStart : LocalDateTime Public

Starting date of the project, compliant to the ISO 8601 (YYYY-MM-DDThh:mm:ssTZD)

ISO 8601, the International Standard for the representation of dates and times https://www.w3.org/TR/NOTE-datetime

[Is static True. Containment is Not Specified.]



dateEnd : LocalDateTime Public

Multiplicity: ([0..1], Allow duplicates: 0, Is ordered: False)

ATTRIBUTES

Ending date of the project, compliant to the ISO 8601 (YYYY-MM-DDThh:mm:ssTZD)

[Is static True. Containment is Not Specified.]

website : URL Public

Multiplicity: ([0..1], Allow duplicates: 0, Is ordered: False)

URL to the web site of the project

[Is static True. Containment is Not Specified.]

description : String Public

Description of the aims, content and target groups of the participatory project

[Is static True. Containment is Not Specified.]

processingStep: ProcessingSteps Public Multiplicity: ([0..1], Allow duplicates: 0, Is ordered: False)

The current processing step of the main project in which the participatory project takes place. The steps can be predefined and the values may vary depending on the country, so they should be defined uniformly in a district/city/region/or even country

[Is static True. Containment is Not Specified.]

areaSize : Real Public

Multiplicity: ([0..1], Allow duplicates: 0, Is ordered: False)

Size of the participatory project area in km²

[Is static True. Containment is Not Specified.]

locationDescription: String Public Multiplicity: ([0..1], Allow duplicates: 0, Is ordered: False)

Qualitative description of the location, e.g. demographics, land use

[Is static True. Containment is Not Specified.]

owner : Organization Public

Name of the person, unit or organization responsible for running the participatory project (project manager)

[Is static True. Containment is Not Specified.]

publisher: Organization Public

Name of person, unit or organization responsible for providing and publishing the data

[Is static True. Containment is Not Specified.]

standardCategories : StandardCategoriesList Public

Standard categories in a list defined by the project owner, e.g. mobility, housing, greenery etc. For each contribution, a value from this list would be chosen to classify it.

[Is static True. Containment is Not Specified.]

ATTRIBUTES

standardSubcategories: StandardSubcategoriesList Public Multiplicity: ([0..1], Allow duplicates: 0, Is ordered: False)

Standard subcategories for a participatory project defined by the project owner. For example the category mobility can have the subcategories pedestrian traffic, vehicle traffic bicycle traffic etc.

[Is static True. Containment is Not Specified.]

referenceSystem : EPSGCode Public

The EPSG code of the original geographical data

[Is static True. Containment is Not Specified.]

projectContributionType : ContributionTypes Public Multiplicity: ([0..1], Allow duplicates: 0, Is ordered: False)

A list of allowed values for the types of contribution in the project. This should be provided by the person or organisation responsible for the participatory project.

[Is static True. Containment is Not Specified.]

customAttribute: CustomAttributeType Public Multiplicity: ([0..*], Allow duplicates: 0, Is ordered: False)

If necessary more custom attributes could be added to the class

[Is static True. Containment is Not Specified.]

ASSOCIATIONS

Association (direction: Bi-Directional)

Source: Public participatoryProjects (Class) ParticipatoryProject

Cardinality: [0..*]

Target: Public mainProject (Class) MainProject
Cardinality: [0..1]

Participatory projects related to a main project

Main project, which the participatory project belongs to

Association (direction: Source -> Destination)

Source: Public (Class) ParticipatoryProject

Target: Public hasAttachment (Class) Attachment Cardinality: [0..*]

Attached files to a project

Association (direction: Bi-Directional)

Source: Public belongToProject (Class) ParticipatoryProject

Target: Public hasParticipatoryText (Class)

Contribution

The participatory project, to which the comments belong

Contributions made in a participatory project

PersonalData

Class in package 'Participatory Data Specification'

Personal data, which will only be collected if needed and the collection and usage agreed, for example when the citizen would like to get reply for their contribution/suggestions; these data won't be published.



ATTRIBUTES [Is static True. Containment is Not Specified.] ✓ email: String Public Multiplicity: ([0..1], Allow duplicates: 0, Is ordered: False) E-Mail address of the author [Is static True. Containment is Not Specified.] ✓ telephone: String Public Multiplicity: ([0..1], Allow duplicates: 0, Is ordered: False) Phone number of the author [Is static True. Containment is Not Specified.] ✓ institution: Organization Public Multiplicity: ([0..1], Allow duplicates: 0, Is ordered: False) in case the author represents an agency or a company, the name of this institution should be filled in [Is static True. Containment is Not Specified.]

ASSOCIATIONS

Association (direction: Destination -> Source)

Source: Public belongTo (Class) Author

Target: Public (Class) PersonalData

Owner of the personal data

Cardinality: [1]

StandardCategoriesList

Enumeration «enumeration» in package 'Participatory Data Specification'

An empty extensible list for the categorization of contributions. This list shall be provided by the project owner.

StandardSubcategoriesList

Enumeration «enumeration» in package 'Participatory Data Specification'

An empty extensible list for the subcategories of contributions. This list shall be provided by the project owner.

AgeCategories

Enumeration in package 'Participatory Data Specification'

A list of the age categories. This list should be defined by the responsible according to the local custom.

CategoryValue

DataType in package 'Participatory Data Specification'

ContributionTypes

Enumeration in package 'Participatory Data Specification'

The data type is to be used to define types of contributions. The list can and should be modified by the responsible person at the project level. Possible values include suggestion, criticism, opinion etc.

ATTRIBUTES	
Suggestion: Public	[Stereotype is «enum». Is static True. Containment is Not Specified.]
	[Stereotype is «enum». Is static True. Containment is Not Specified.]
Opinion: Public	[Stereotype is «enum». Is static True. Containment is Not Specified.]

CountryCodes

DataType in package 'Participatory Data Specification'

The ISO country codes are described in the ISO 3166 international standard.

These codes are used throughout the IT industry by computer systems and software to ease the identification of country names. For a full list of the codes see:

https://www.iso.org/obp/ui/#search

CustomAttributeType

DataType in package 'Participatory Data Specification'

Custom defined attribute type

EPSGCode

DataType in package 'Participatory Data Specification'

Genders

Enumeration in package 'Participatory Data Specification'

ATTRIBUTES	
Male: Public	[Stereotype is «enum». Is static True. Containment is Not Specified.]
Female: Public	[Stereotype is «enum». Is static True. Containment is Not Specified.]
Other: Public	[Stereotype is «enum». Is static True. Containment is Not Specified.]

Geometry

DataType in package 'Participatory Data Specification'

Data type for the geometry, this can be a point, a line or a polygon

IdType

DataType in package 'Participatory Data Specification'

A UUID or an unique identifier.

A universally unique identifier (UUID) is a 128-bit number used to identify information in computer systems.

It's displayed in 5 groups separated by hyphens, in the form 8-4-4-12 for a total of 36 characters (32 alphanumeric characters and 4 hyphens). For example:

123e4567-e89b-12d3-a456-426655440000

KeywordValue

DataType in package 'Participatory Data Specification'

LanguageTag

DataType in package 'Participatory Data Specification'

An IETF language tag indicating the language that will be used throughout the rest of the files. This is a string that defines a single language tag only. The tag structure has been standardized by the Internet Engineering Task Force (IETF) in Best Current Practice (BCP) 47; the subtags are maintained by the IANA Language Subtag Registry. IETF language tags are used by computing standards such as HTTP, HTML, XML, and PNG.

For example, the tag en stands for English; es-419 for Latin American Spanish; rm-sursilv for Sursilvan

See also https://tools.ietf.org/html/bcp47 and https://en.wikipedia.org/wiki/IETF_language_tag for details about the format of this tag

LAU

DataType in package 'Participatory Data Specification'

To meet the demand for statistics at a local level, Eurostat maintains a system of Local Administrative Units (LAUs). These LAUs comprise the municipalities and communes of the European Union.

For a updated list see:

https://ec.europa.eu/eurostat/web/nuts/local-administrative-units

LocalDateTime

DataType in package 'Participatory Data Specification'

Defines a local date time value for ... in a format that is ISO 8601 compliant. The value is a string of the form: YYYY-MM-DDThh:mm:ss

Where:

- YYYY represents the year digits, such as 2019
- MM represents the month digits, such as 11
- DD represents the date digits, such as 15
- hh represents the hour digits in 24 hour format, such as 14
- mm is optional and represents the minutes from 00 to 59
- ss is optional and represents the seconds from 00 to 59

Using the above example values, the local date time string would be written as: 2019-11-15T14:00:00. This corresponds to 2PM on November 15, 2019. The location for this time, or time zone, needs to separately defined to facilitate time conversions across different regions

MimeTypes

DataType in package 'Participatory Data Specification'

ProcessingSteps

Enumeration «enumeration» in package 'Participatory Data Specification'

The Processing step should be defined by the responsible according to the local law or practice

ProjectTypes

Enumeration in package 'Participatory Data Specification'

A predefined list of the project types/plan types (e.g. comprehensive plan, urban design, etc.) This should be defined by the project owner according to the local practice

SentimentType

DataType in package 'Participatory Data Specification'

StatusValue

Enumeration in package 'Participatory Data Specification'

Different status of the contribution, this can be expanded accordingly

ATTRIBUTES	
New: Public	[Is static True. Containment is Not Specified.]
	[Is static True. Containment is Not Specified.]
Finished: Public	[Is static True. Containment is Not Specified.]
Categorized: Public	[Is static True. Containment is Not Specified.]

URL

DataType in package 'Participatory Data Specification'